





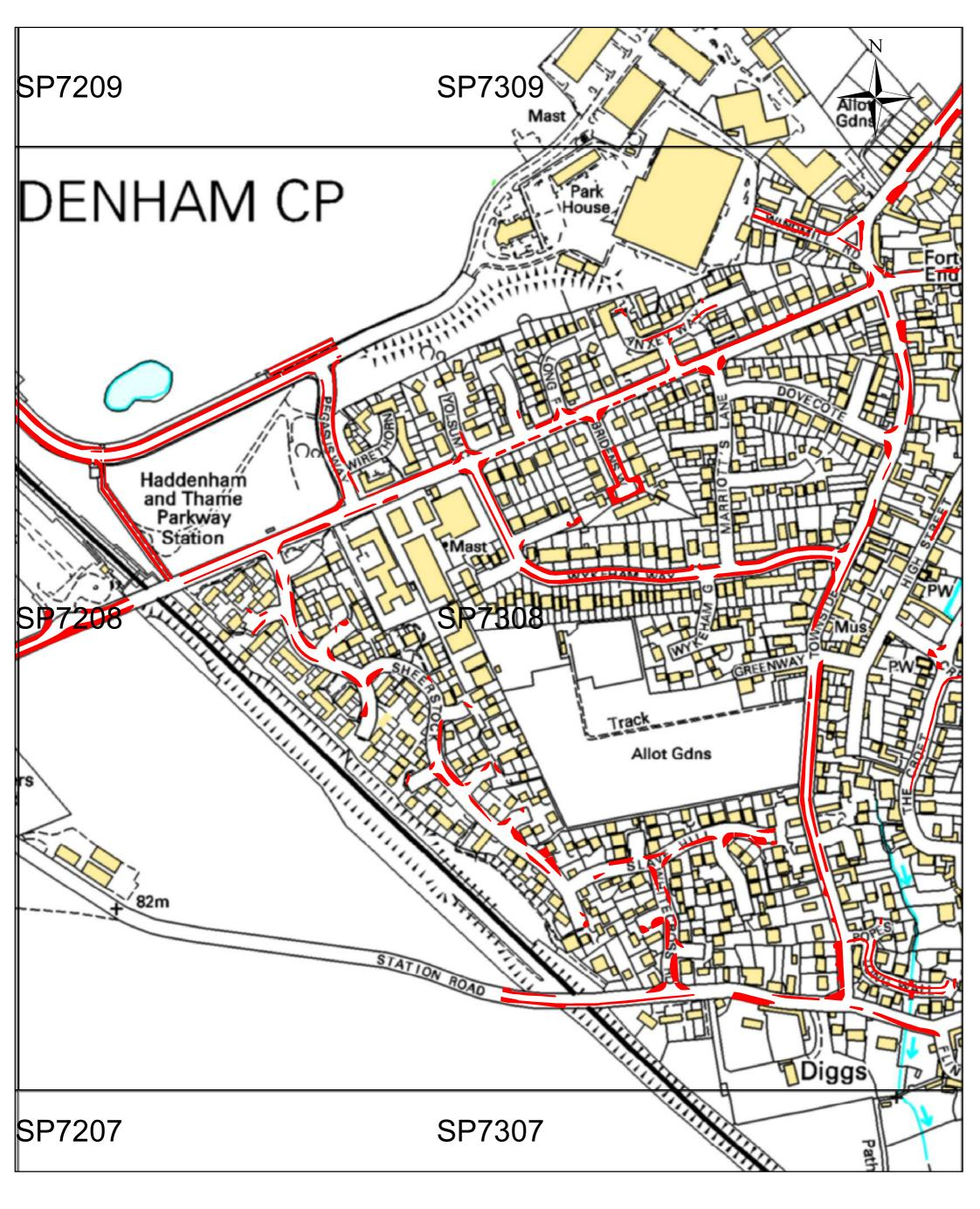
Scale: 1:8,451 at A

is map is reproduced from Ordnance Survey material with the rmission of Ordnance Survey on behalf of the controller of Her Majesty's ationary Office® Crown Copyright. Unauthorised reproduction infringes own Copyright and may lead to prosecution or civil proceedings.

Haddenham. Grass Cutting Areas.



N:\Transportation\Ringway Jacobs
\Programme Asset Management Business Support\
RJ ASSET MANAGEMENT
\Drawing Register\Grass Cutting Plans\Haddenham.mxd





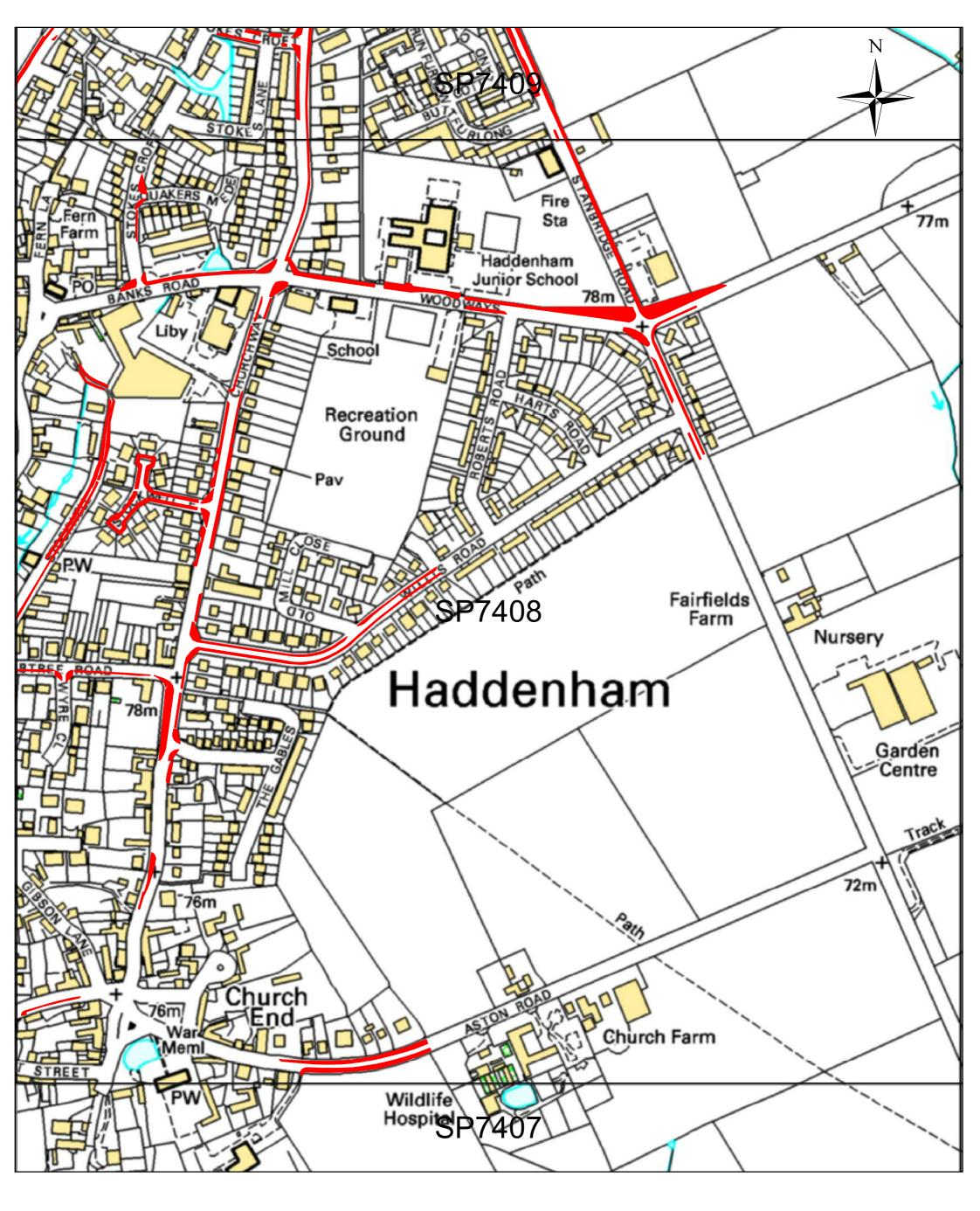
BCC_Grass_Cutting_Areas
Network Operations

Network Operations
June 2014

Urban Grass Cutting 2014

Grid Reference: SP7308 Version 1





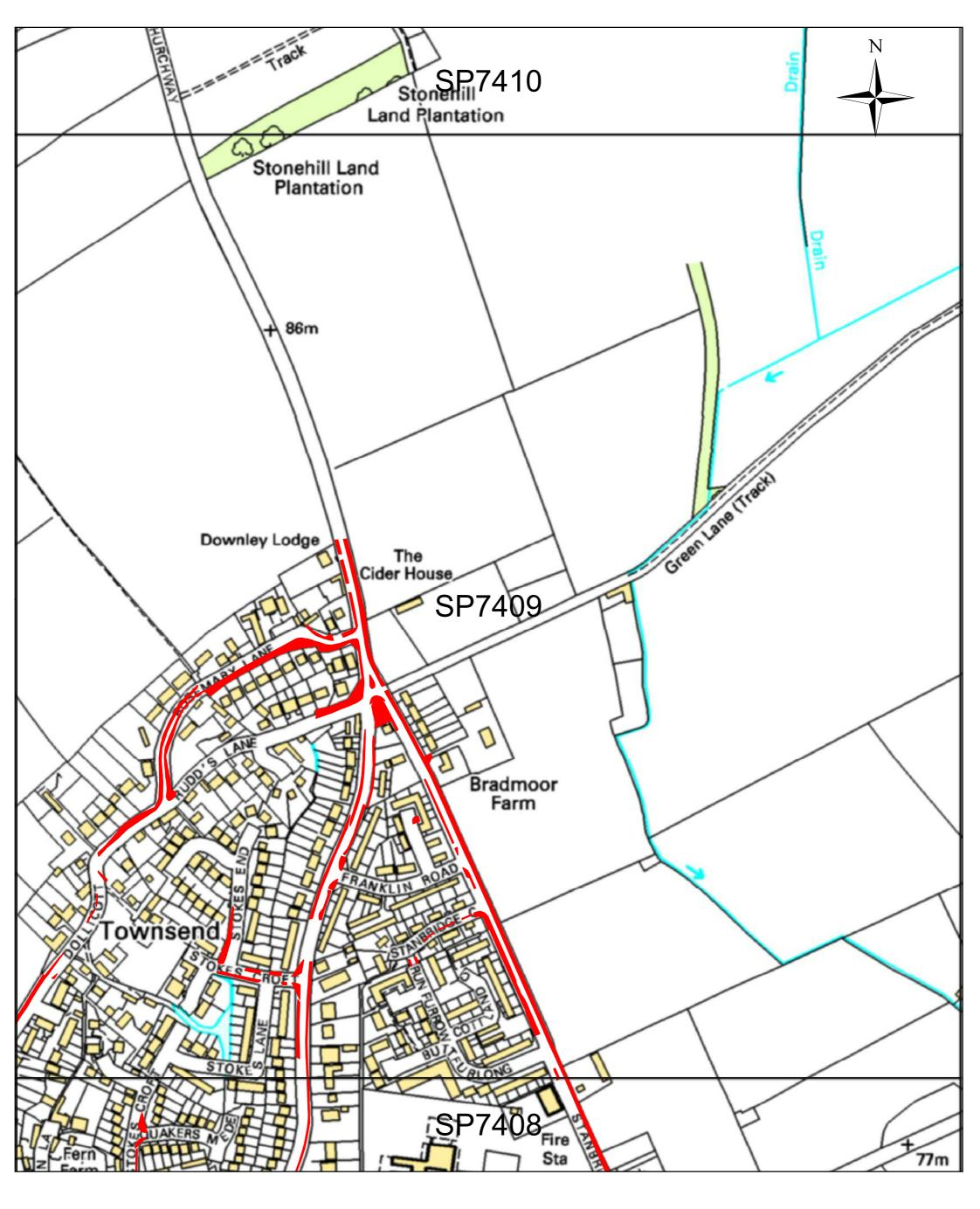


BCC_Grass_Cutting_Areas **Network Operations** June 2014

Grid Reference: SP7408 Version 1

Urban Grass Cutting 2014







BCC_Grass_Cutting_Areas **Network Operations**

June 2014

Urban Grass Cutting 2014

Grid Reference: SP7409 Version 1

